National Park Service




Rivers, Trails, and Conservation Assistance Program



With our Partners:

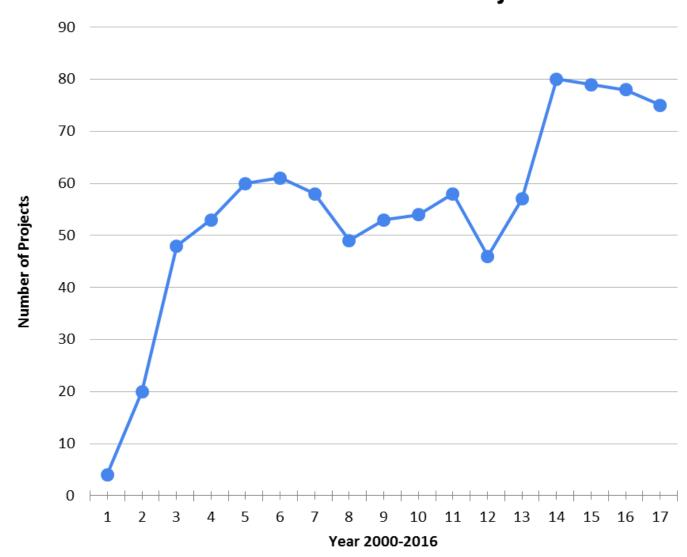
- Protect 1,000 miles of river
- Create over 2,000 miles of trails
- Conserve more than 70,000 acres of open space





NATIONAL PARK SERVICE

National RTCA Water Trail Projects



Every water trail must have:



- □ A local managing organization or partnership to care about and manage the trail.
- □ Support by the local community and local government.
- ☐ A minimum level of public access to support a trail experience.
- □ Public information provided online or in print to market the trail to potential trail users, to help them find the trail, plan their trip, use the trail safely, and learn about the natural/cultural resources


Celebrating:

- 21 National Water Trails
- 3366 miles of trail
- 20 States

A National System of Exemplary Water Trails.



A distinctive national network of exemplary water trails which are designated by the Secretary of the Interior. The trails within the National Water Trails System are cooperatively supported and sustained.



- Protect and restore
 America's rivers, shorelines,
 and waterways and conserve
 natural areas along
 waterways
- Increase access to outdoor recreation on shorelines and waterways



A distinctive national network of exemplary water trails which are designated by the Secretary of the Interior. The trails within the National Water Trails System are cooperatively supported and sustained.



Who Designates Them?

- Designated by the Secretary of the Interior or the Secretary of Agriculture
- Recognized as part of the National Trails System

Who Manages Them?

Managed by a local management entity (local, state, or federal government agency; nonprofit organization; interagency organization)



A distinctive national network of exemplary water trails which are designated by the Secretary of the Interior. The trails within the National Water Trails System are cooperatively supported and sustained.

NWTS Program Benefits

- Inclusion in the NWTS Learning Network, a community that mentors and promotes the development of water trails and shares BMPs
- Inclusion on the NWTS website and database
- Receipt of a set of NWTS markers
- Access to technical assistance from NWTS program partners and through the learning network (American Rivers, River Network, RMS)
- Access to funding opportunities



A distinctive national network of exemplary water trails which are designated by the Secretary of the Interior. The trails within the National Water Trails System are cooperatively supported and sustained.

Criteria for National Recreation Trails

- The trail (and its access points) must be open to public use and be designed, constructed, and maintained according to best management practices, in keeping with the anticipated use.
- The trail is in compliance with applicable land use plans and environmental laws.
- The trail will be open for public use for at least 10 consecutive years after designation.
- The trail designation must be **supported by the landowner(s)**, (public or private), on which access points exist.



Best Management Practice Category: Recreation Opportunities



Recreation Opportunities



Education





Community Support



Public Information



Trail Maintenance





Definition:

The water trail route has established public access points that accommodate a diversity of trip lengths and provide access to a variety of opportunities for recreation and education.

Launches and Access Sites



Prepare to Launch! Guidelines for Assessing,
Designing, and Building Launch Sites for Carry-in
Watercraft is a resource designed to help river and
water trail managers and park planners build 'put-in
and take out' sites as they address the evolving
needs of paddlers and other users.

Connectivity

How well the water trail connects with other water trails, land recreation networks, and public transportation networks including sidewalks, bike trails, bus routes, etc.

Bronx River Blueway NRT Map



Map of Access points along the water trail showing street grid.

Online Interactive Map

The Mississippi National River and Recreation Area has created an online interactive map to integrate the water trail into the regional transportation networks. The map shows bikeshare stations, bike routes, bus stops, rail stations, and streets.

http://rivertripplanner.org/

www.nps.gov/watertrails



A distinctive national network of exemplary water trails which are designated by the Secretary of the Interior. The trails within the National Water Trails System are cooperatively supported and sustained.

Island Loop Trail
Huron River
Kitsap Peninsula
Black Canyon
Bayou Teche
Chattahoochee River NRA
Mississippi River NRA
Bronx River Greenway
Willamette River Water Trail
Hudson River Water Trail
Mississippi/ Great River WT
Okefenokee NWR
Alabama Scenic River Trail
Kansas River Water Trail
Rock River Water Trail
Waccamaw River Blue Trail
Mississippi River National Recreation Area and Trail
Great Miami River Water Trail
Arkansas River Water Trail
Kankakee River Water Trail
Kitsap Peninsula Water Trails

	ported and sustained.
11 miles	(Port Huron, MI)
104 miles	(Ann Arbor, MI)
371 miles	(Seattle, WA)
30 miles	(Arizona, Nevada)
131 miles	(Los Angeles, CA)
48 miles	(Atlanta, Georgia)
76 miles	(Minneapolis, MN
8 miles	(New York, NY)
216 miles	(Oregon)
256 miles	(New York)
121 miles	(St. Louis, MS)
120 miles	(Georgia)
631 miles	(Alabama)
173 miles	(Kansas City, KS)
330 miles	(Qaud Cities, IL)
100 miles	(South Carolina)
76 miles	(Mississippi)
291 miles	(Ohio)
192 miles	(Arkansas)
133 miles	(Indiana)
371 miles	(Washington)

Island Loop National Water Trail

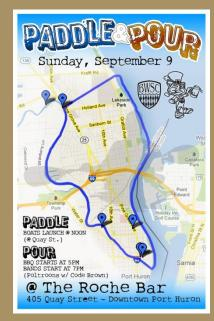






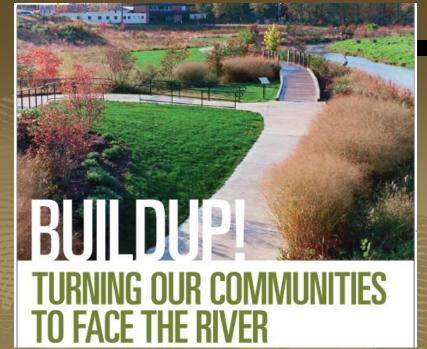






Huron River National Water Trail









EXPERIENCE YOUR AMERICA



Lake Michigan Water Trail

One lake, four states, all trails, a world class destination connecting people to adventure and exploration around Lake Michigan. 1600 miles, 760 MI miles















*There is at least 1 water trail reported in every state except Oklahoma, but only 26 states have statewide water trail programs. 2015 NPS-RTCA survey

Statewide Water Trail Programs

- Connecticut NGO
- Georgia NGO
- Pennsylvania Partnership
- Florida Partnership
- Minnesota State
- Texas State
- Iowa State



Southeast Michigan Water Trails

- 1. Blueways of St. Clair (17)
- 2. Clinton River Water Trail
- 3. Detroit Heritage River WT
- 4. Huron River National WT
- 5. Lake St. Clair Coastal WT
- 6. Monroe County Water Trails (6)
- 7. Rouge River Water Trail





National Water Trails Forum 2015



UpNorth TV









- National Park Service
- River Network
- River Management Society
- Huron River Water Trail
- St. Clair County
- Michigan Sea Grant
- Riverside Kayak Connection

36 views





Saginaw Bay Watershed Water Trails

- 1. Saginaw Bay Water Trail
- 2. Cass River Water Trail
- 3. Flint River Water Trail
- 4. Shiawassee River Water Trail





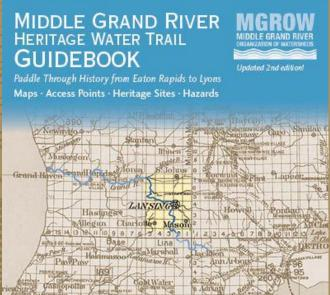
Grand River Water Trail - 250 miles













Jackson County, Upper Grand River Watershed Alliance, LIAA

WMEAC, Ottawa Co. Parks, GVSU



For More Information

National Water Trail System
 www.nps.gov/watertrails



- Toolbox
- Prepare to Launch http://www.rivermanagement.org/prepare-to-launch
- NPS Rivers, Trails and Conservation
 Assistance Program <u>www.nps.gov/rtca</u>

Barbara_Nelson-Jameson@nps.gov

